

Mark James LLM, DPA, DCA Prif Weithredwr, *Chief Executive,* Neuadd y Sir, Caerfyrddin. SA31 1JP *County Hall, Carmarthen. SA31 1JP*

Annwyl Gynghorydd,

PWYLLGOR CYNLLUNIO - DYDD MAWRTH, 11^{EG} GORFFENNAF, 2017

Gweler yn amgaeedig, yr atodiadau a cynlluniau ar gyfer y cyfarfod uchod.

Rhif ar yr Eitem Agenda

3.1 a) <u>S/35029 - NEWID DEFNYDD TY ALLAN YN 12 CWB CI, DURCLAWDD FACH, LLANNON, LLANELLI, SA14 8JW</u> (Tudalennau 3 - 22)
 3.2 b) <u>S/33342 - ADEILADU 240 O BRESWYLFEYDD YNGHYD Â MYNEDFEYDD CYSYLLTIEDIG I GERDDWYR A CHERBYDAU, LLEFYDD PARCIO A GWAITH TIRWEDDU (MATERION A GADWYD YN ÔL O RAN CAIS AMLINELL S/15702) AR DIR GENWEN FARM, Y BYNEA, LLANELLI, SA14 9PH (Tudalennau 23 - 72)
 3.3 c) <u>S/35542 - DARPARU LLECYN CHWARAE GWASTAD I'R CYHOEDD SY'N CYNNWYS FFRÂM DDRINGO I'R GORLLEWIN O FEINI'R ORSEDD YM MHARC HOWARD, LLECYN CHWARAE, PARC HOWARD, LLANELLI, SA15 3LQ
</u></u>

Yn gywir,

Mark James DYB

Prif Weithredwr

Amg



(Tudalennau 73 - 90)

Mae'r dudalen hon yn wag yn fwriadol

Eitem Rhif 3.1

ADRODDIAD PENNAETH CYNLLUNIO, CYFARWYDDIAETH YR AMGYLCHEDD

REPORT OF THE HEAD OF PLANNING, DIRECTORATE OF ENVIRONMENT

AR GYFER PWYLLGOR CYNLLUNIO CYNGOR SIR CAERFYRDDIN/

TO CARMARTHENSHIRE COUNTY COUNCIL'S PLANNING COMMITTEE

AR 11EG GORFFENNAF 2017 ON 11TH JULY 2017

> I'W BENDERFYNU/ FOR DECISION

ATODIAD ADDENDUM Ardal De/ Area South







ADDENDUM – Area South

Application Number	S/35029
Proposal & Location	CHANGE OF USE OF AN OUTBUILDING TO 12 KENNELS AT DURCLAWDD FACH, LLANNON, LLANELLI, SA14 8JW

DETAILS:

CONSULTATIONS

Local Member – County Councillor E Dole has requested that the Committee visits the site as there is a potential noise impact on third party properties.



Y PWYLLGOR CYNLLUNIO PLANNING COMMITTEE

11 GORFFENNAF 2017

11 JULY 2017

RHANBARTH Y DE

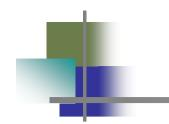
AREA SOUTH



CEISIADAU YR ARGYMHELLIR EU BOD YN CAEL EU CYMERADWYO

APPLICATIONS RECOMMENDED FOR APPROVAL

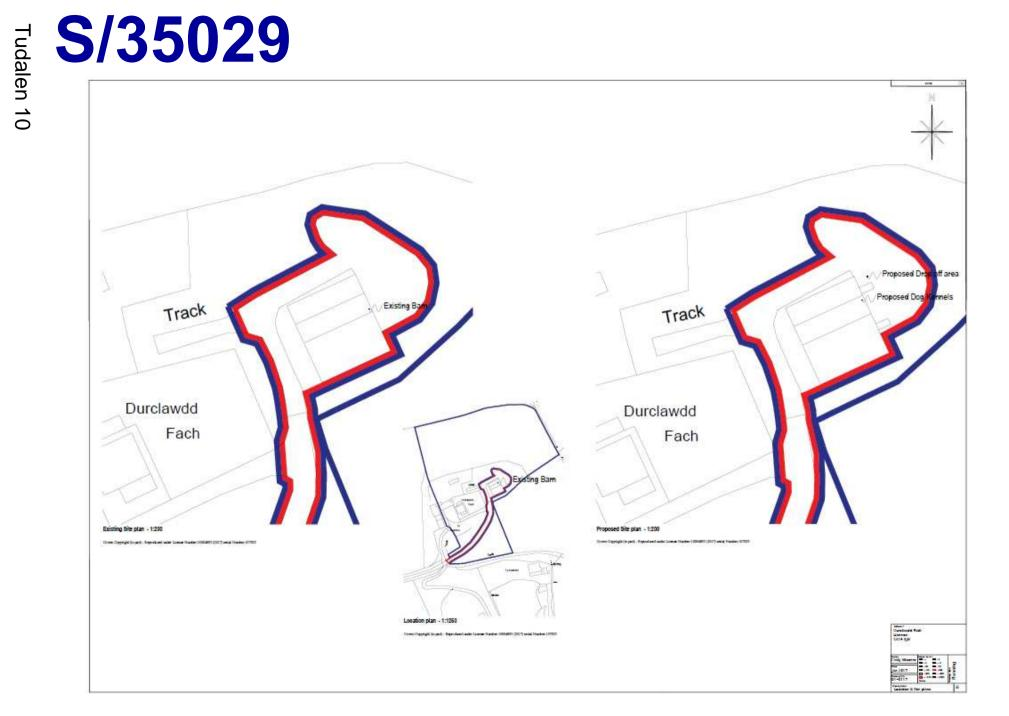




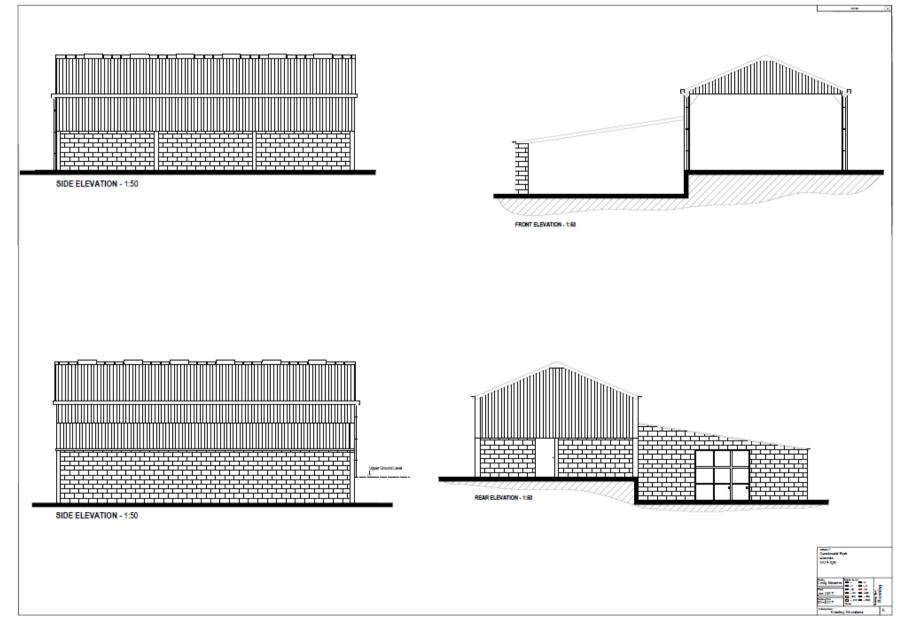


atin "horal Annes Stores Walk End 1 5 fact Durclawdo . 274 -tid Pro F Llannon HL Lichi Hwaid Bryngelle 38.1 Genidward Cott Gelly Rwydd vite PW • Shaft (de) Llwyn-teg R Sewage Works Vorg Cwm dell cym . 1000 Cwith-Howeb Cefn-y-bryn Banc Maw 140

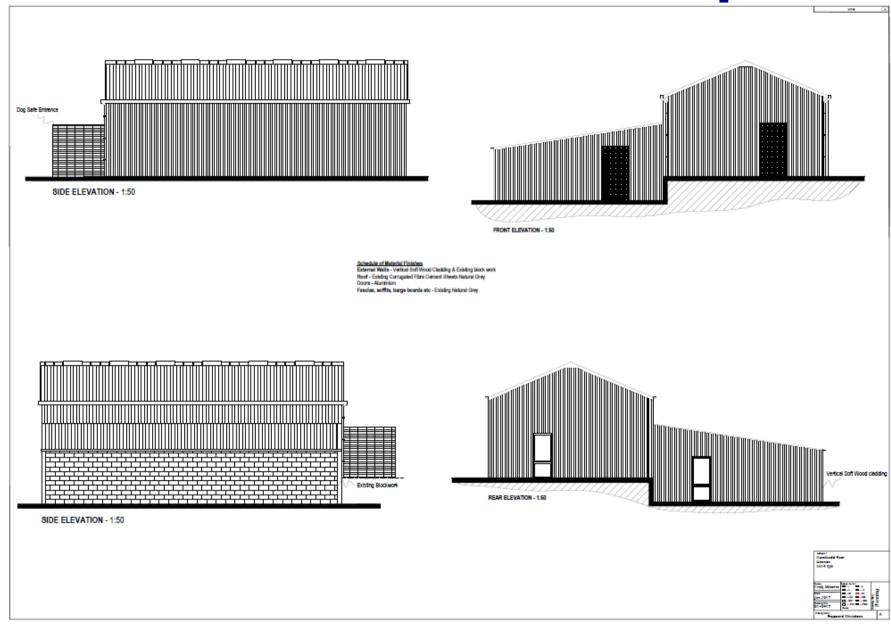








Proposed






























Mae'r dudalen hon yn wag yn fwriadol

Eitem Rhif 3.2

ADRODDIAD PENNAETH CYNLLUNIO, CYFARWYDDIAETH YR AMGYLCHEDD

REPORT OF THE HEAD OF PLANNING, DIRECTORATE OF ENVIRONMENT

AR GYFER PWYLLGOR CYNLLUNIO CYNGOR SIR CAERFYRDDIN/

TO CARMARTHENSHIRE COUNTY COUNCIL'S PLANNING COMMITTEE

AR 11EG GORFFENNAF 2017 ON 11TH JULY 2017

> I'W BENDERFYNU/ FOR DECISION

ATODIAD ADDENDUM Ardal De/ Area South





ADDENDUM – Area South

Application Number	S/33342
Proposal & Location	CONSTRUCTION OF 240 DWELLINGS TOGETHER WITH ASSOCIATED VEHICULAR AND PEDESTRIAN ACCESSES, CAR PARKING AND LANDSCAPING (RESERVED MATTERS TO OUTLINE S/15702) AT LAND AT GENWEN FARM, BYNEA, LLANELLI, SA14 9PH

DETAILS:

Application No. S/33342

APPRAISAL

Further to recent enquiries from the Welsh Government regarding the proposal and its likely impact upon the environment, officers are satisfied that the ES submitted represents a robust and relevant assessment of the likely impact of the development upon the environment and in particular the CBEEMS in the context of the current reserved matters application. The ES demonstrates that, with the implementation of the counteracting measures proposed as part of the development and secured by the conditional requirements of the outline permission, the development will not have a significant effect upon the features and objectives of the CBEEMS either alone or in combination with other developments.

In addition to the above, the applicant has submitted an updated Construction Environmental Management Plan (CEMP) and Landscape Management and Maintenance Plan in support of the application which correct anomalies in the previous versions of both Plans. The updated Plans are considered to be acceptable and NRW have confirmed their acceptance of the mitigation measures set out in the CEMP.

The submission of these updated plans require consequential changes to the wording of condition no. 2 and Note no.1 contained in the main report presented to the Committee. The condition and note are therefore to be amended to read as follows:

CONDITIONS

- 2 The development shall be carried out in accordance with the following approved plans and documents:-
 - Chedworth (village) floor plans and elevations (CD-WD10-REV N) received on 24 December 2016;
 - Roseberry (village) floor plans and elevations (RS-WD16-REV S) received on 24 December 2016;
 - Clayton corner (village) floor plans and elevations (CCA-WD16-REV G) received on 24 December 2016;
 - Clayton (village) floor plans and elevations (CA-WD16-REV D) received on 24 December 2016;

- Hatfield (village) floor plans end elevations (HT-WD16-REV R) received on 24 December 2016;
- Souter (village) floor plans and elevations (SU-WD-16-REV S) received on 24 December 2016;
- Rufford (village) floor plans and elevations (RF-WD16-REV R) received on 24 December 2016;
- Hanbury (village) floor plans and elevations (HB-WD16-REV P) received on 24 December 2016;
- Morden (village) floor plans and elevations (MR-WD16 REVK) received on 24 December 2016;
- Chedworth corner special (village) floor plans and elevations GDC-WD06) received on 24 December 2016;
- WHQS floor plans and elevations (WD01) received on 29 March 2017;
- WHQS floor plans and elevations (WD04) received on 29 March 2017;
- Garage floor plans and elevations (SGD-10) received on 24 December 2016;
- Phasing plan (PP01 REV A) received on 20 June 2017;
- Site sections (SS-01 REV A) received on 9 February 2016;
- Drawing Area Network Plan (BY23) received on 24 March 2016;
- Drainage betterment works option 2 (10082-200-Rev D) received on 24 March 2017;
- Detailed soft landscape proposals plan (TDA.2183.01C) received on 20 June 2017;
- Pumping station compound (10082-202) received on 19 May 2017;
- Northern pumping station compound (10082-203) received on 16 June 2017;
- Management and maintenance plan (MMP-01 Rev. B) received 21 June 2017;
- 1:400 and 1:1600 scale tree constraints plans received 18 January 2016;
- Engineering Layout Plan (10082-102 REV I) received on 19 May 2017;
- Engineering Layout Plan (10082-100 REV E) received on 30 March 2017;
- Engineering Layout Plan (10082-101 REF F) received on 30 March 2017;
- Location Plan (LP-01-REV D) received on 7 March 2017;
- Planning Layout (PL-01-REV H) received on 29 March 2017;
- Site Investigation Report 11583/JJ/15/SI and Supplementary Letter Report received on 31 March 2016;
- Landscape Specification and Management Plan (Rev A updated March 2017) received on 19 May 2017;
- Ecological Management Plan (March 2016) received on 1 April 2016;
- Drainage Strategy Report (March 2017 Rev C) received on 7 March 2017;
- Construction Environmental Management Plan (June 2017) received on 23 June 2017;
- Dust Emission Control Plan (June 2017) received on 20 June 2017;
- Arboricultural Method Statement (March 2017) received on 7 March 2017.

REASONS

2 To ensure that only the approved works are carried out.

NOTE(S)

1 The applicant/developers attention is drawn to the conditional requirements of the outline planning permission (S/15702) to which this development relates. The following conditions of the outline planning permission are hereby fully/partially discharged:

Condition no. 5 – Scheme of Widening and Improvement of Genwen Road - **PARTIALLY DISCHARGED.**

- 5 This discharge of condition relates to the following schedule of plans:
 - Engineering Layout Plan (10082-102 REV I) received on 19 May 2017;
 - Engineering Layout Plan (10082-100 REV E) received on 30 March 2017;
 - Engineering Layout Plan (10082-101 REF F) received on 30 March 2017;
 - Planning Layout (PL-01-REV H) received on 29 March 2017.

Condition no. 7 – Ground Contamination – PARTIALLY DISCHARGED

7 This partial discharge of condition relates to Site Investigation Report 11583/JJ/15/SI and Supplementary Letter Report received on 31 March 2016.

Condition no. 8 – Noise Management Plan and Dust Mitigation Plan – FULLY DISCHARGED

8 This discharge of condition relates to the Construction Environmental Management Plan (June 2017) received on 23 June 2017 and the Dust Emission Control Plan (June 2017) received on 20 June 2017.

Condition no. 9 – Phasing – PARTIALLY DISCHARGED

9 This partial discharge of condition relates to the Phasing plan (PP01 REV A) received on 20 June 2017.

Condition no. 11 – Landscaping – FULLY DISCHARGED

- 11 This discharge of condition relates to the following schedule of plans and documents:
 - Detailed Soft Landscape Proposals Plan (TDA.2183.01C) received on 20 June 2017;
 - Management and Maintenance Plan (MMP-01 Rev. B) received 21 June 2017;
 - Landscape Specification and Management Plan (Rev A updated March 2017) received on 19 May 2017;
 - Ecological Management Plan (March 2016) received on 1 April 2016;
 - Arboricultural Method Statement (March 2017) received on 7 March 2017;
 - 1:400 and 1:1600 scale tree constraints plans received 18 January 2016.

Condition no. 12 – Finished Levels – FULLY DISCHARGED

- 12 This discharge of condition relates to the following schedule of plans:
 - Engineering Layout Plan (10082-102 REV I) received on 19 May 2017;

- Engineering Layout Plan (10082-100 REV E) received on 30 March 2017;
- Engineering Layout Plan (10082-101 REF F) received on 30 March 2017;
- Site sections (SS-01 REV A) received on 9 February 2016.

Condition no. 13 – Surface Water – PARTIALLY DISCHARGED

- 13 This discharge of condition relates to the following schedule of plans and documents:
 - Engineering Layout Plan (10082-102 REV I) received on 19 May 2017;
 - Engineering Layout Plan (10082-100 REV E) received on 30 March 2017;
 - Engineering Layout Plan (10082-101 REF F) received on 30 March 2017;
 - Drainage Strategy Report (March 2017 Rev C) received on 7 March 2017.

Condition no. 14 – Construction Management Plan – FULLY DISCHARGED

14 This discharge of condition relates to the Construction Environmental Management Plan (June 2017) received on 23 June 2017.

Condition no. 15 – Removal of Suspended Solids from Surface Water – FULLY DISCHARGED

15 This discharge of condition relates to the Construction Environmental Management Plan (June 2017) received on 23 June 2017.

Condition no. 17 – Site Waste Management Plan - FULLY DISCHARGED

17 This discharge of condition relates to the Construction Environmental Management Plan (June 2017) received on 23 June 2017.

Condition no. 18 – Ecological Management Plan - FULLY DISCHARGED

- 18 This discharge of condition relates to the following schedule of plans and documents:
 - Detailed Soft Landscape Proposals Plan (TDA.2183.01C) received on 20 June 2017;
 - Management and Maintenance Plan (MMP-01 Rev. B) received 21 June 2017;
 - Landscape Specification and Management Plan (Rev A updated March 2017) received on 19 May 2017;
 - Ecological Management Plan (March 2016) received on 1 April 2016;
 - Arboricultural Method Statement (March 2017) received on 7 March 2017;
 - 1:400 and 1:1600 scale tree constraints plans received 18 January 2016.

Condition no. 19 – Foul Drainage - PARTIALLY DISCHARGED

- 19 This discharge of condition relates to the following schedule of plans and documents:
 - Engineering Layout Plan (10082-102 REV I) received on 19 May 2017;
 - Engineering Layout Plan (10082-100 REV E) received on 30 March 2017;
 - Engineering Layout Plan (10082-101 REF F) received on 30 March 2017;
 - Drainage Strategy Report (March 2017 Rev C) received on 7 March 2017.

Condition no. 20 - Surface Water Removal - PARTIALLY DISCHARGED

- 20 This discharge of condition relates to the following schedule of plans and documents:
 - Drawing Area Network Plan (BY23) received on 24 March 2016;
 - Drainage betterment works option 2 (10082-200-Rev D) received on 24 March 2017;
 - Drainage Strategy Report (March 2017 Rev C) received on 7 March 2017.



Y PWYLLGOR CYNLLUNIO PLANNING COMMITTEE

11 GORFFENNAF 2017

11 JULY 2017

RHANBARTH Y DE

AREA SOUTH



CEISIADAU YR ARGYMHELLIR EU BOD YN CAEL EU CYMERADWYO

APPLICATIONS RECOMMENDED FOR APPROVAL









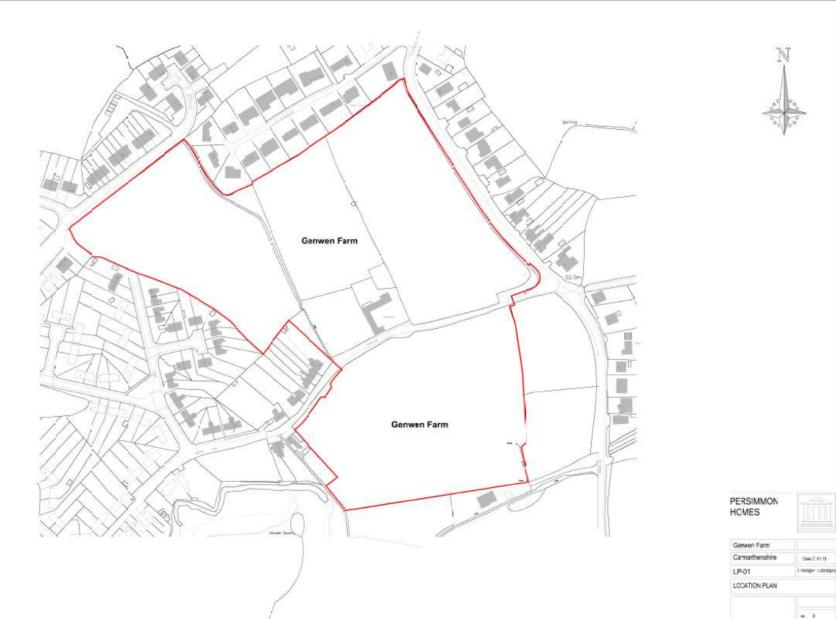
1





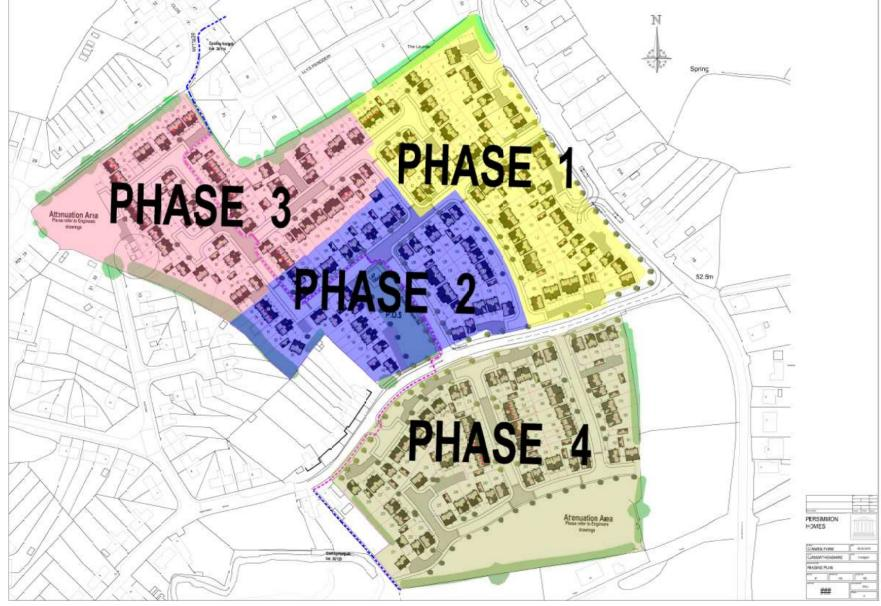
























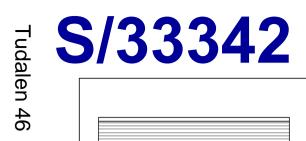
























































































Mae'r dudalen hon yn wag yn fwriadol

Eitem Rhif 3.3

ADRODDIAD PENNAETH CYNLLUNIO, CYFARWYDDIAETH YR AMGYLCHEDD

REPORT OF THE HEAD OF PLANNING, DIRECTORATE OF ENVIRONMENT

AR GYFER PWYLLGOR CYNLLUNIO CYNGOR SIR CAERFYRDDIN/

TO CARMARTHENSHIRE COUNTY COUNCIL'S PLANNING COMMITTEE

AR 11EG GORFFENNAF 2017 ON 11TH JULY 2017

> I'W BENDERFYNU/ FOR DECISION

ATODIAD ADDENDUM Ardal De/ Area South





ADDENDUM – Area South

Application Number	S/35542
Proposal & Location	TO PROVIDE A FLAT PUBLIC PLAY AREA INCLUDING A CLIMBING STRUCTURE WEST OF THE GORSEDD CIRCLE IN PARC HOWARD AT PLAY AREA, PARC HOWARD, LLANELLI, SA15 3LQ

DETAILS:

CONSULTATIONS

Neighbours/Public – Five additional letters of representation have been received raising the following concerns and objections:-

- Health and safety;
- Unsympathetic addition to the historic park visually dominant and overdevelopment;
- Lack of consultation public money would be better spent on maintaining current provision within the park;
- Lack of justification;
- No proposals to re-instate unauthorised works;
- Coal mining risks.

It is considered that the above matters replicate original concerns received which are already addressed within the main body of the Planning Committee report.

On balance it is considered that the proposed development by its location and nature will not have an adverse effect on the registered historic park and garden, or the setting of the park or listed buildings contained within it.



Y PWYLLGOR CYNLLUNIO PLANNING COMMITTEE

11 GORFFENNAF 2017

11 JULY 2017

RHANBARTH Y DE


AREA SOUTH



CEISIADAU YR ARGYMHELLIR EU BOD YN CAEL EU CYMERADWYO

APPLICATIONS RECOMMENDED FOR APPROVAL





S/35542



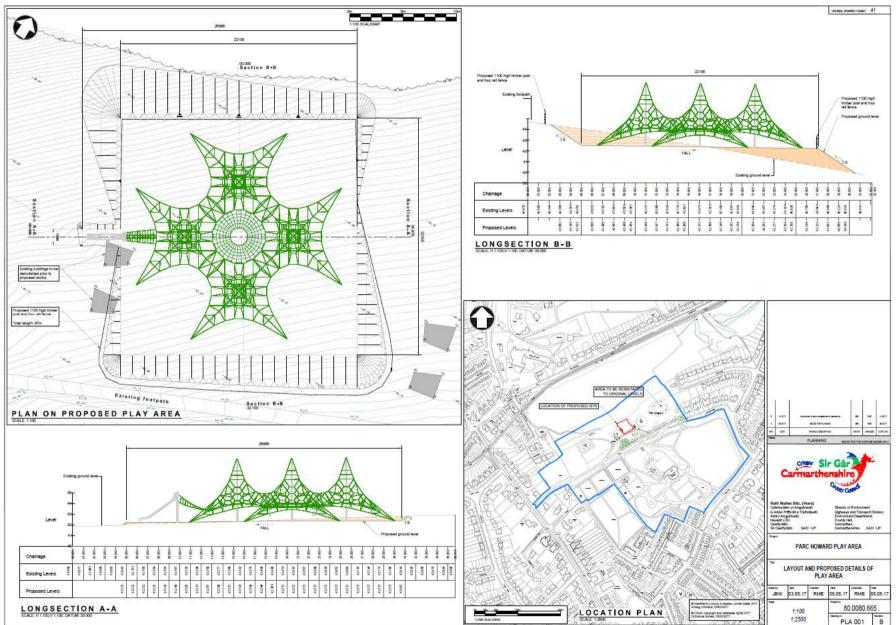


E









S/35542

Tudalen 80





Tudalen 81





S/35542



























Mae'r dudalen hon yn wag yn fwriadol